Volume 10, No. 2, December 2021, pp. 237-248 DOI: http://dx.doi.org/10.32832/astonjadro.v10i2

TRAFFIC ACCIDENT POINT ANALYSIS, ON PRIMARY ARTERIAL ROAD-SUKABUMI DISTRICT

Paikun Paikun, Wahyudi Faris, Ardin Rozandi

Civil Engineering Departement, Nusa Putra University, Sukabumi, INDONESIA E-mail: <u>paikun@nusaputra.ac.id</u>, <u>wahyudi.faris_ts17@nusaputra.ac.id</u>, <u>ardin.rozandi@nusaputra.ac.id</u>

ABSTRACT

The increasing number of residents every year causes the need for transportation to also increase, this also occurs on the Sukabumi-Bogor Primary Arterial Road which is a road with a fairly high volume of traffic flow, in addition because the industrial center and tourism sector are located right on the national road, Insufficient geometric roads caused by the increasing number of vehicles is also a factor that affects the high number of traffic accidents along the Cibadak – Bogor Road. The purpose of this study was to analyze the characteristics of the accident-prone areas (blackspots) on the Jl. Surya Kencana, Pamuruyan Village, Cibadak District - Jl. Raya Ciutara, Pondok Kaso Landeuh Village, Parungkuda District. The method used in this study is the EAN (Equivalent Accident Number) method and the Cussum (Cumulative Summery) method. From the results of the weighting using the EAN method, it was identified STA 1, STA 4, STA 5, and STA 6 were blackspots. Meanwhile, the Cussum method identified STA 1, STA 4, STA 5, STA 6, and STA 9 as blackspots. The right type of handling for accident-prone locations from the observations, among others, is making a thunder strip facility close to the zebra cross area to reduce vehicle speed and installing a safety fence on the shoulder of the road so as to minimize road crossings that directly cross the road without using zebra cross facilities.

Kata Kunci: traffic; accident, blackspot; EAN Method (Equivalent Accident Number).

Received:	Revised:	Accepted:	Available online:
2021-06-10	2021-09-03	2021-09-20	2021-10-19

INTRODUCTION

Safety, security, comfort and efficiency of a road section are things that must be owned in geometric road planning (Elly, 2006). Specifications such as road alignment planning, road bodies consisting of road shoulders and traffic lanes, bends, road slopes, as well as improvements and embankments need handling to improve road performance (Paikun, Reffy W Andriani SP, et al. 2021). Good road performance can be an influence on road conditions and can run in traffic. And vice versa if the performance is especially close to boring congestion or traffic jams on the road at peak traffic times (Paikun, Suminar, et al. 2021).

Transportation needs that increase a long with the increase in population will indirectly trigger traffic problems (Amiruddin, 2019). Aspects such as road geometry, people, and vehicles are the main factors in traffic problems. Currently, the handling of traffic accident-prone locations, including the definition, and priority of modifications has a tracted attention and is used as an approach to improve the level of traffic safety on roads (Aghajani et al., 2017).

Population growth causes the volume of traffic on a road to increase. The traffic volume that is not in accordance with the geometric capacity of the road causes the road to accommodate more than the road performance capacity, it has an impact on the decline in road service performance, resulting in various activities being disrupted. This indirectly raises the risk of traffic accidents. The accident itself consists of 4 types, namely Fatal Injury Accidents or Death, Serious Injury Accidents, and Minor Injury Accidents.

Accident cases are difficult to minimize and increase as the length of the road increases and the number of vehicle movements increases. The increase in the number of transportation caused by a busy population with the growth of problems in the field of traffic on the Cibadak - Bogor National

Road section. Traffic problems usually grow faster than attempts to solve transportation problems, resulting in time getting worse as time goes on.

Cibadak National Road - Bogor is a road that connects Sukabumi Regency and Bogor Regency. This makes the road segment has a heavy traffic volume, with various activity centers such as offices, development centers, industrial and tourism sectors that cause various kinds of traffic problems. This condition of course causes traffic to become congested and this can lead to various traffic problems such as frequent traffic jams and accidents on the Cibadak - Bogor National Road section.

Traffic accidents are caused by many factors. The condition of the road surface is uneven, bumpy and many holes in each lane. The holes on the road surface are sometimes not visible to the vehicle driver, the consequences are very fatal. It is necessary to improve the road surface so that it can be passed safely and comfortably. Motorized driving requires comfort and safety so that drivers can arrive at their destination on time (Syaiful.S, Lasmana.L, 2020; Syaiful.S, Akbardin.J, 2020).

Research purposes

- 1. To identify the location of the blackspot traffic accident-prone points on the Jl. Surya Kencana, Des.Pamuruyan, Kec. Cibadak Jl. Raya Ciutara, Dec. Pondok Kaso Landeuh, District Parung Kuda.
- 2. To obtain alternative handling at the location of traffic accident-prone points (blackspot) to reduce the accident rate on Jl. Surya Kencana, Des.Pamuruyan, Kec. Cibadak Jl. Raya Ciutara, Dec. Pondok Kaso Landeuh, District Parung Kuda.

Basic Theory

Ranking With EAN (Equivalent Accident Number) Calculation. The weighting of human victims uses the EAN method (Pignataro, 1973), which is the weighting of the accident equivalent number referring to the cost of traffic accidents. EAN is calculated by adding up the incidence of accidents for each kilometer of road length and then multiplied by the weight value according to the severity level.

One method to calculate the number of accidents is to use the EAN (Equivalent Accident Number) method, which is a weighting of the equivalent number of accidents based on the cost of traffic accidents. The weight value adjusted for severity multiplied by the number of accidents on each road STA is a way of using EAN (Pignataro, 1973).

EAN is calculated by adding up the incidence of accidents for each kilometer of road length and then multiplied by the weight value according to the severity level. The standard weight values used are Death (MD) = 12, Serious injury (LB) = 6, Minor injury (LR) = 3, Damage to vehicle (K) = 1 (Soemitro, 2005).

EAN formula: EAN = 12 MD + 6 LB + 3 LR + 1 K

It can be declared as an accident-prone area if the EAN value obtained exceeds the stipulation limit. The Upper Control Limit (BKA) and Upper Control Limit (UCL) in the EAN method are used in determining the boundaries of disaster-prone areas.

 Upper Control Limit Method (BKA) The upper control limit method is a method for identifying limits on the level of accidents with the average value of all accidents that occur, with the following equation (Bolla, 2013):

$$\mathbf{BKA} = \mathbf{C} + \mathbf{3} \ \sqrt{\mathbf{C}}$$

Where: C = Average accident rate (EAN)

238

(2)

(1)

(3)

2) Metode Upper Control Limit (UCL) The upper control limit method is a method for determining the accident-prone area with the highest accident-prone level, so that the accident point is obtained. With the equation below:

UCL =
$$\lambda + \Psi x \sqrt{([\lambda/m) + (0.829)/m + (1/2 x m)]}$$

Where:

 $\lambda = Average \ accident \ EAN$

 $\Psi =$ Probability factor 2.576

m = Unit of Exposure, in kilometers

It can be seen in Table 1. The probability factor value (Ψ), which is often used is 2,576 with a probability of 0.005 and 1.645 with a probability of 0.05.

Probability	Ψ
0,005	2,576
0,0075	1,96
0,05	1,64
0,075	1,44
0,10	1,282

Segments above the road with accident rates that are within the control limits of the above road sections are accident-prone areas (Department of Settlement and Regional Infrastructure, 2004).

Cumulative Summer (Cussum)

Cussum is a method of determining blackspots by looking at the cusum graph which is a meetoddee in determining quality in detecting the mean value (Austroad, 1992. Cusum values can be searched with the following equation:

1.	Finding the Mean Value (W)	
	ne equation below:	
И	$W = \frac{\Sigma x i}{L \ x \ T}$ Where:	(4)
	W = Mean Value	
	$\Sigma i = \text{Number of Accidents}$	

 $\Sigma i =$ Number of Accidents

L = Number of Stations

T = Time / period

S1 = Xi - W

Where :

S1 = First year cussum

Xi = Number of accidents per segment in the first year

$$S2 = (S1 + (X2 - W))$$
 (6)
Where:

S1 = First year Cussum

S2 = Second year Cussum

X2 = Number of accidents per segment in the second year

$$S3 = (S2 + (X3-W))$$
 (7)

(5)

Where : S2 = Second yearCussum S3 = third yearCussum X2 = Number of accidents in the third year

Negatif value (-0,)

The classification in determining accident-prone points (black spots) in Table 2 is as follows:

Tabl	e.2 Classification of Accident-Prone Point	Determination (Austroad, 1992)
No.	Cussum Score (S1)	Criteria
1.	Positif value $(0,)$	Accident-prone

Not prone to accidents

RESEARCH METHODS

Research Location

2.

This research is located on the Primary Arterial Road, Sukabumi Regency, while the traffic accidentprone areas are analyzed along \pm 10 km, starting from JL. Surya Kencana (Pamuruyan Cibadak Bridge) – Jl Raya Ciutara, Parungkuda.

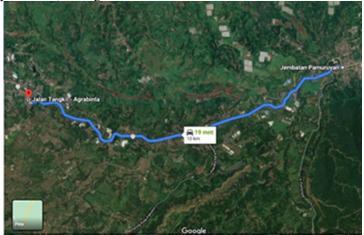
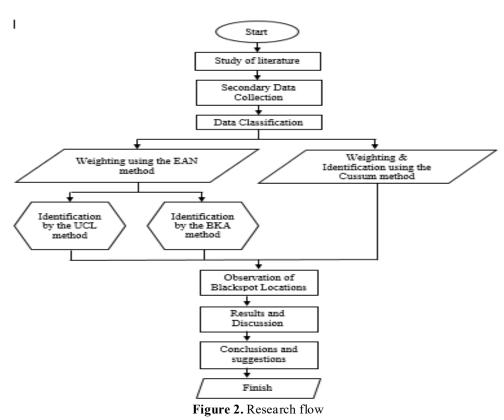


Figure 1. Research Location

Research flow chart

ASTONJADRO: Jurnal Rekayasa Sipil

Volume 10, No. 2, December 2021, pp.237-248 DOI: http://dx.doi.org/10.32832/astonjadro.v10i2



RESULTS AND DISCUSSION

Based on the number of traffic accidents

The number of traffic accidents on Suryakencana Street, Des. Pamuruyan, Kec. Cibadak - Raya Ciutara Street, Des. Pondok Kaso Landeuh, Kec.Parung Kuda, from 2018 to 2020 experienced an up and down graph.

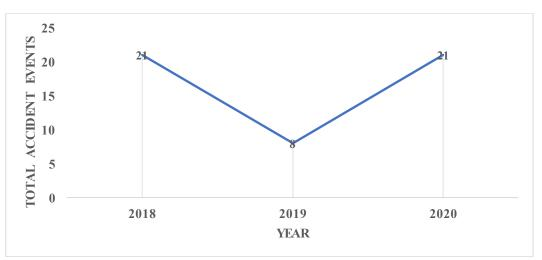


Figure 3. Number of Traffic Accidents

Road User Engagement

From 2018 to 2020 on Suryakencana Street, Des. Pamuruyan, Kec Cibadak - Raya Ciutara Street, Des. Pondok Kaso Landeuh, Kec. Parung Kuda, showed that the most involved types of vehicles were motorbikes with 47 vehicles, 17 large trucks, 16 pedestrians, 13 mini buses, small trucks and pick-up / colt boxes respectively 7 vehicles and 1 bus each can be seen in Figure 4.

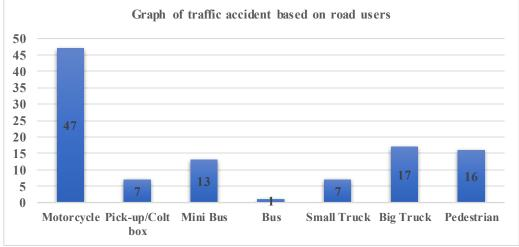
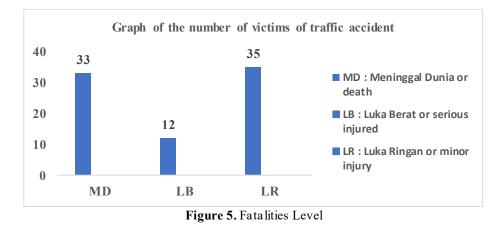


Figure 4. Road User Engagement

Fatalities

In the Suryakencana Street section, Pamuruyan Village, Cibadak District - Raya Ciutara Street, Pondok Kaso Landeuh Village, Parung Kuda District from 2018 to 2020, 33 people died, 12 were seriously injured, and 35 people were slightly injured seen on figure 5.

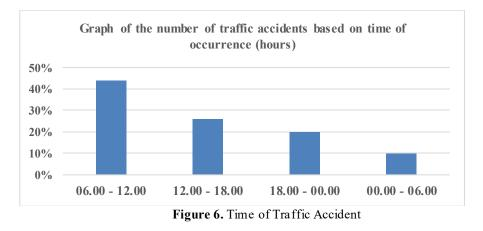


Time of Accident (Hours)

The results of the analysis based on the time of the accident can be seen in Figure 6 that the highest accidents occurred during busy hours, namely 06.00 - 12.00 hours with a total of 22 accidents (44%). Whereas the time for the least number of accidents was in the early morning hours between 00.00 - 06.00 with 5 accidents, data can be seen in Figure 6.

ASTONJADRO: Jurnal Rekayasa Sipil

Volume 10, No. 2, December 2021, pp. 237-248 DOI: <u>http://dx.doi.org/10.32832/astonjadro.v10i2</u>



Weighting Analysis Using the EAN (Equivalent Accident Number) Method

After the accident data is obtained from the Satlantas Polres Sukabumi Regency, the data on victims of death, serious injuries, and minor injuries is divided based on the location of the incident or each STA, then weighting is applied to the EAN method. STA which has an EAN value large can be identified as a Blackspot if the value of EAN exceeds the value of the Upper Crisis Limit or Upper Control Limit. The results of the EAN weighting can be seen in table 3 below:

NO	Station	VICTIM		1	Accident Rate	Dealders
		MD	LB	LR	EAN	Ranking
1	STA 0,000 - 1,000	7	0	3	93	1
2	STA 1,000 - 2,000	4	0	1	51	6
3	STA 2,000 - 3,000	2	3	2	39	8
4	STA 3,000 - 4,000	4	2	5	69	4
5	STA 4,000 - 5,000	4	2	6	72	3
6	STA 5,000 - 6,000	5	2	4	78	2
7	STA 6,000 - 7,000	0	0	0	0	10
8	STA 7,000 - 8,000	2	3	3	42	7
9	STA 8,000 - 9,000	3	0	9	63	5
10	STA 9,000 - 10,000	2	0	2	30	9
	AMOUNT	33	12	35	537	

Analysis of Accident Prone Areas with BKA (Batas Kritis Atas)

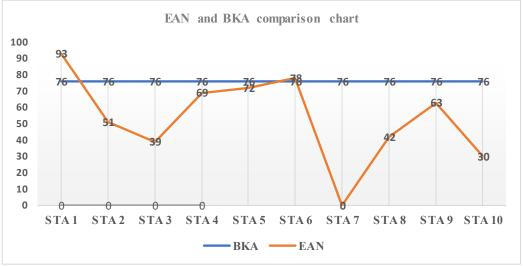


Figure 7. Value of EAN to BKA

Figure 7 above explains that STA 1 with EAN 93 and STA 6 with EAN 78 are identified as blackspots because they have a higher EAN than BKA.

Analysis of Accident Prone Areas with Upper Control Limit (UCL)

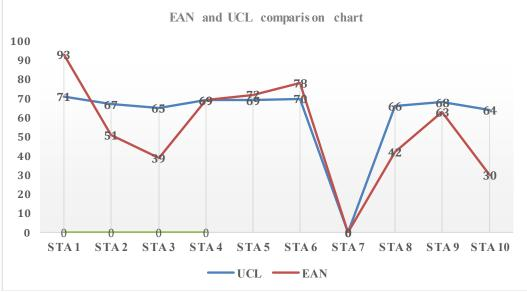


Figure 8. Comparison of EAN and UCL

Figure 8 above explains that the STA which has an EAN value greater than the UCL value is STA 1 with an EAN value of 93 from the UCL value of 71, and STA 5 with an EAN value of 72, and a UCL value of 69, then STA 6 with an EAN value of 78 from the UCL value of 70. The results of the analysis using this method, there are 3 STAs that have an EAN value greater than the BKA value so that the 3 STAs on the road are categorized as accident-prone STAs according to UCL.

Blackspot Analysis Using the Cussum Method

ASTONJADRO: Jurnal Rekayasa Sipil

Volume 10, No. 2, December 2021, pp. 237-248 DOI: http://dx.doi.org/10.32832/astonjadro.v10i2

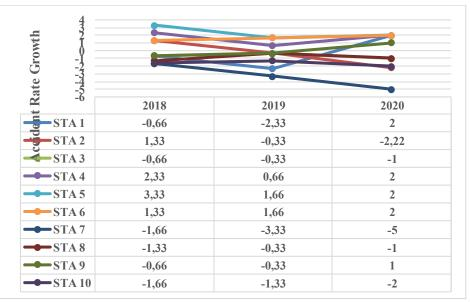


Figure 9. Graph of Blackspot Analysis Using the Cussum Method

Based on the results of the analysis with the Cussum method, the identified points / STA prone to traffic accidents on Suryakencana Street, Cibadak–Raya Ciutara Street, Cicurug are located at STA 1, STA 4, STA 5, STA 6, and STA 9.

Existing Condition

After the blackspot identification process, direct observations were made in the field to find out problems related to road facilities and utilities as well as driver behaviors that were considered dangerous and resulted in traffic accidents. STA 1 starts from JL. Surya Kencana (Pamuruyan Bridge) – JL. Siliwangi (Ongkrak gas station). This area has a road length of approximately 1 km, geometrically there are climbs and descents combined with bends, in the middle of this area or approximately 0.500 km from the Pamuruyan bridge there is a Cikidang-Plabuhan Ratu intersection, on the edge of the road there are clinics, schools, and shops. which shows that this area is a fairly crowded area during peak hours, in addition to the existence of high schools, intersection s, and other public facilities, this area has quite a lot of pedestrians and public transportation waiting for prospective passengers. The following is the existing condition of STA 1 on the JL road section. Surya Kencana (Pamuruyan Bridge) – JL. Siliwangi (Ongkrak gas station) as follows:



Figure 10. Existing Condition of STA 1

Finding problems related to road facilities, driver behavior and the surrounding community based on observations at STA 1, among others, there are bumpy roads and potholes, project vehicles or factory logistics carriers entering and leaving the road area making the roads dirty with sand and soil, zebra crossings or bridges This road crossing can endanger public road pedestrians, guardrails are no longer feasible, and also other problems such as piles of household garbage on the side of the road, which is dangerous if garbage is spilled onto the highway and is run over by two-wheeled vehicles, invisible roadside lines There are quite a lot of street lights but only a few work, some are even blocked by tree branches,

CONCLUSION

This study has identified the characteristics of areas that often occur in traffic accidents. From the results of survey data processing using the EAN method, it was found that the BKA crisis limit (Upper Control Limit) at STA 1 with EAN 93, and STA 6 with EAN 78 had an EAN value higher than the BKA determination value of 76. This means that The area is an accident-prone area. At the UCL crisis limit (Upper Control Limit), it is known that STA 1 with EAN 93 is higher than UCL 71, STA 5 with EAN 72 is higher than UCL 69, and STA 6 with EAN 78 is higher than UCL 70 based on the blackspot point determination. Meanwhile, using the Cussum method, it was identified that STA 1, STA 4, STA 5, STA 6, and STA 9 on the Jl. Surya Kencana, Pamuruyan Village, Cibadak District - Jl. Raya Ciutara, Pondok Kaso Landeuh Village, Parung Kuda District is an accident-prone area (Blackspot). The results of the observations show that in accident-prone areas there is a lack of complete infrastructure and road markings, therefore it is recommended to related parties to avoid adding border lines to road bodies, adding accident-prone warnings, procuring nonpermanent roads, repairing damaged roads in segment Jl. Surya Kencana, Pamuruyan Village, Cibadak District – Jl. Raya Ciutara, Pondok Kaso Landeuh Village, Parung Kuda District in an area that is an accident-prone area (Blackspot). Apart from that, it is necessary to increase supervision by taking firm action against traffic violators. The public needs to be aware of driving to obey the existing traffic rules for the sake of mutual safety.

ACKNOWLEDGMENT

Praise and gratitude the author prays for the presence of Allah SWT, because thanks to His grace the author can continue to be given healthy blessings so that he can carry out this research to completion. The authors also thank the rector and director of LPPM Nusa Putra University, for their support this research can be completed. The authors also thank the supervisors who have provided

support and input that greatly helped the author in completing this research, and also to the SATLANTAS POLRES SukabumiRegency because thanks to the help of information and support this research could be carried out.

REFERENCES

Abadi Dwi Saputra, 2017. Studi Tingkat Kecelakaan Lalu Lintas Jalan di Indonesia Berdasarkan Data KNKT (Komite Nasional Keselamatan Transportasi) dari Tahun 2007-2016. Warta Penelitian Perhubungan, Sekretariat Badan Penelitian Dan Pengembangan Perhubungan, 29 (2), pp.179-190. (Indonesian). <u>https://ojs.balitbanghub.dephub.go.id/index.php/warlit/article/view/557</u>

Aghajani, M.A., Dezfoulian, R.S., Arjroody, A.R., dan Rezaei, M. 2017. Applying GIS to Identify the Spatial and Temporal Patterns of Road Accidents Using Spatial Statistics: Case Study Ilam Province, Iran. Transportation Research Procedia, 25, pp.2126–2138. https://www.sciencedirect.com/science/article/pii/S2352146517307160?pes=vor

Anonim, 1993. Peraturan Pemerintah Republik Indonesia No.43 tahun 1993, Tentang Prasarana dan Lalu Lintas Jalan. Jakarta: Pemerintah Republik Indonesia. (Indonesian).

Amiruddin Akbar Fisu . 2019. Tinjauan Kecelakaan Lalu Lintas antar Wilayah pada Jalan Trans Pprovinsi Sulawesi Selatan. PENA TEKNIK, 4 (1), pp. 53-56. (Indonesian). https://unanda.ac.id/ojs/index.php/jiit/article/view/215/185

Austroad, 1992. Perencanaan Lalu Lintas dan Transportasi. Bandung: ITB. (Indonesian).

Austroads, 2002. Road Safety Audit, 2nd., Austroads. Sydney.

Bakar, I.H. 1995. Menuju Lalu Lintas dan Angkutan Jalan Yang Tertib. Direktorat Jendral Perhubungan Darat. Jakarta, Indonesia.

Bolla Evelyn, M, 2013. Analisis Daerah Rawan Kecelakaan Lalu Lintas (Studi Kasus Ruas Jalan Timor Raya Kota Kupang), Tugas akhir, Jurusan Teknik Sipil, Universitas Kupang, Kupang. (Indonesian).

Direktorat Keselamatan Transportasi Darat (DKTD), (2007). Pedoman Operasi Accident Black Spot Investigation Unit/Unit Penelitian Kecelakaan Lalu Lintas (ABIU/UPK), Jakarta: Direktorat Jenderal Perhubungan Darat, Direktorat Keselamatan Transportasi Darat, Kementerian Perhubungan Republik Indonesia. (Indonesian).

Diklat Jalan Berkeselamatan, PU, 2016. Pengenalan Rekayasa Keselamatan Jalan. Jakarta, Indonesia. (Indonesian).

Elly Tri Pujiastutie, 2006. Pengaruh Geometrik Jalan Terhadap Kecelakaan Lalu Lintas di Jalan Tol (Studi Kasus Tol Semarang dan Tol Cikampek). Tesis, Jurusan Teknik Sipil, Universitas Dipenogoro, Semarang. (Indonesian).

Gito, Sugiyanto, and Fadli Ari. 2017. "Identifikasi Lokasi Rawan Kecelakaan Lalu Lintas (Black Spot) Di Kabupaten Purbalingga, Jawa Tengah" 19 (2): 128–35. (Indonesian).

Gito Sugianto, Ari Fadli, 2017. Identifikasi Lokasi Rawan Kecelakaan Lalu Lintas (Black Spot) di Kabupaten Purbalingga, Jawa Tengah. Jurnal Teknik Sipil & Perencanaan, 19 (2), pp.128-135. (Indonesian). <u>http://journal.unnes.ac.id/nju/index.php/jtsp/article/view/10768/6995</u>

Paikun, Reffy W Andriani SP, Faldi Destaman, and Dede Winardi. 2021. "ROAD GEOMETRIC FEASIBILITY IN ROAD SAGARANTEN – TEGALBULEUD KM.BDG 175+100"10(1): 117–34. http://ejournal.uika-bogor.ac.id/index.php/ASTONJADRO/article/view/4213

Paikun, Elis Suminar, Aldi Irawan, and Saiful Bahri. 2021. "DETERMINING ROAD HANDLING ACCORDING TO THE LEVEL OF DAMAGE USING SURFACE DISTRESS INDEX (SDI) METHOD (Case Study on Jl. Merdeka 1 Sukabumi City)" 10 (1): 135–49. http://ejournal.uikabogor.ac.id/index.php/ASTONJADRO/article/view/4265/2554

Pedoman Konstruksi Bangunan, PU, 2004. Penanganan Lokasi Rawan Kecelakaan Lalu Lintas. Jakarta, Indonesia. (Indonesian).

Pignataro, Louis J. 1973. Traffic Engineering: Theory and Practice. Prentice-Hall.

Soemitro, Ria Asih Aryani. 2005. Accident Analysis Assessment to The Accident Influence Factors On Traffic Safety Improvement (Case: Palangka Raya - Tangkiling National Road). Proceedings of the Eastern Asia Society for Transportation Studies, Vol. 5, pp. 2091 – 2105. https://citeseerx.ist.psu.edu/viewdoc/download?doi=10.1.1.517.6051&rep=rep1&type=pdf

Syaiful S. & Lasmana L. 2020. Study about level of railway road damage railways with sustainable PCI method, ARPN Journal of Engineering and Applied Science. 15(8): 962-968. http://www.arpnjournals.org/jeas/research_papers/rp_2020/jeas_0420_8184.pdf

Syaiful S. & Akbardn J. 2020. Civil Engineering Students' Conceptual Understanding On Centrifugal Force Implementation Through Geometrical Design Of Inter-City Road In Indonesia. International Journal Of Scientific & Technology Research 9 (10), pp 345-349. <u>https://www.ijstr.org/final-print/oct2020/Civil-Engineering-Students-Conceptual-Understanding-On-Centrifugal-Force-Implementation-Through-Geometrical-Design-Of-Inter-city-Road-In-Indonesia.pdf</u>